

Chapter 17.0 - References

Document No.: 60047441_EAR_RP_017_0 \\AUBNE1FP001\Jobs\Projects\60047441\6. Draft Docs\6.1 Reports\Environment\EAR_FinalDraft_PublicRelease\60047441_EAR_RP_017_0.doc

17.0 References

Abbs, D., McInnes, K., and Rafter, T. 2007. The Impact of Climate Change on Extreme Rainfall and Coastal Sea Levels over South-East Queensland. CSIRO, Aspendale, Victoria.

Australia. Department of the Environment, Water, Heritage and the Arts. 2008. Reducing Greenhouse Gas Emissions. http://www.environment.gov.au/settlements/transport/fuelguide/environment.html (Accessed 22/01/2009)

Australia. Department of the Environment, Water, Heritage and the Arts. 2008. *Approved Conservation Advice for Cryptostylis hunteriana (Leafless Tongue-orchid)*. http://www.environment.gov.au/

Australia. Department of the Environment, Water, Heritage and the Arts. 2008. Protected matters search tool. http://www.environment.gov.au (Accessed 01/08/2008)

Australia. Department of the Environment, Water, Heritage and the Arts. 2008. *Species Profiles and Threats Database: Anthochaera phrygia -Regent Honeyeater.* http://www.environment.gov.au (Accessed 20/08/2008)

Australia. Department of the Environment, Water, Heritage and the Arts. 2008. *Species Profiles and threats database: Merops ornatus-Rainbow Bee-eater.* http://www.environment.gov.au (Accessed 20/08/2008)

Australia. Department of the Environment, Water, Heritage and the Arts. EPBC Act Protected Matters Search Tool

Australian Biological Resources Study. 2008. *Persoonia amaliae*. In Flora of Australia Online, derived from Flora of Australia Volumes 16 (1995), 17A (2000) and 17B (1999), products of ABRS, Commonwealth of Australia. http://www.anbg.gov.au (Accessed 3/07/2008)

Australian Bureau of Statistics. 2001. Motor Vehicle Census, Cat. no. 9309.0. Canberra: ABS.

Australian Bureau of Statistics. 2005. Motor Vehicle Census, Cat. no. 9309.0. Canberra: ABS.

Australian Bureau of Statistics. 2006. Census Data. Canberra: ABS.

Australian Greenhouse Office, Department of the Environment and Water Resources. 2005. 2005 National Climate Change Adaptation Program.

http://www.climatechange.gov.au/impacts/publications/pubs/nccap.pdf (Accessed 05/02/2009)

Australian Greenhouse Office, Department of the Environment and Water Resources. 2007. Climate Change Adaptation Actions for Local Government.

http://www.climatechange.gov.au/impacts/publications/pubs/local-government.pdf (Accessed 02/03/09)

Australian Landslide Database; Geoscience Australia. Available online http://webmap.ga.gov.au/landslides/?site=landslides

Australian Museum. 2005. *Birds in Backyards*. http://www.birdsinbackyards.net/. (Accessed 29/08/2008)

Australian National Resource Atlas, 2001. *Australian Agriculture Assessment - National Land and Water Resources Audit (2001)*. Canberra, ACT.

Barrett, M.E., Zuber, R.D., Collins, E.R., Malina, J.F., Charbeneau, R.J. and Ward, G.H. 1995. *A Review and Evaluation of Literature Pertaining to the Quantity and Control of Pollution from Highway Runoff and Construction*. Centre for Research in Water Resources, University of Texas, Online Report 95-5.

Bassett. 2009. Kenmore Bypass Operational Noise Report.

Bean, A. R. 1997. *Lilaeopsis brisbanica (Apiaceae), a new species from Queensland, Australia.* Austrobaileya 5(1):145-148.

Beckman GG. 1987. The Soil Landscapes of Brisbane and South-eastern Environs. Brisbane, Queensland.

Brack, C. 1999. Stand basal area. Forest Measurement and Modelling. http://sres-associated.anu.edu.au

Brisbane City Council. 1997. *Moggill Creek Catchment Management Plan, June 1997*. Brisbane City Council Catchment Management Unit, Department of Works, Brisbane.

Brisbane City Council and the Moreton Bay Waterways and Catchments Partnership. 2006. Water Sensitive Urban Design - Technical Design Guidelines for SEQ, Version 1. Brisbane, Queensland





Brisbane City Council. 2001. *Cubberla Creek Waterway Management Plan, November 2001*. Brisbane City Council, Brisbane.

Brisbane City Council. 2004. *Water for Today and Tomorrow: An Integrated Water Management Strategy for Brisbane*. http://www.brisbane.qld.gov.au/BCC:STANDARD:913280704:pc=PC_1504 (Accessed 14/10/2008).

Brisbane City Council. 2007. *Pre-State Interest Review Draft CityShape Implementation Strategy.* Brisbane City Council: Brisbane.

Brisbane City Council. 2008. *Brisbane City Plan 2000: Amended July 2008*. Brisbane City Council: Brisbane.

Brisbane City Council. 2008. Know Your Creek: Cubberla and Witton Creeks.

www.brisbane.qld.gov.au/bccwr/environment/documents/know_your_creek_cubberla&witton_2008.pdf (Accessed 1/09/2008).

Brisbane City Council. 2008. Know Your Creek: Moggill Creek.

http://www.brisbane.qld.gov.au/bccwr/environment/documents/know_your_creek_moggill_2008.pdf (Accessed 1/09/2008).

Brisbane City Council. 2008. *My Neighbourhood*. http://myneighbourhood.brisbane.qld.gov.au/ (Accessed 2/12/2008)

Bryan, W.H & Jones, O.A. 1951. *Geological map of the city of Brisbane*. Brisbane, Queensland.

Bureau of Meteorology. 2007. Climate. http://www.bom.gov.au/climate/ (Accessed 04/02/2009)

Bureau of Meteorology. 2008. Weather Observations. http://www.bom.gov.au. (Accessed 13/09/2008)

Bureau of Rural Sciences after Commonwealth Scientific and Industrial Research Organisation. 1991. Digital Atlas of Australian Soils (ARC/INFO vector format). http://www.brs.gov.au/data/datasets

Cameron, M and Cunningham, R.B. 2006. *Habitat selection at multiple spatial scales by foraging Glossy Black-cockatoos*. Austral Ecology 31: 597–607

Carnovale F, and Tilly K. 1995. MAQS Consultancy - Emissions Inventory Report prepared by the Environment Protection Authority of Victoria, 1995

Carys Swanwick, Department of Landscape, University of Sheffield and Land Use Consultants. 2002. Landscape Character Assessment, Guidance for England and Scotland. Countryside Agency and Scotlish Natural Heritage. Wetherby, West Yorkshire.

Counihan, R. and Webb, G. 2001. *Water quality in Moggill, Oxley and Nundah Creeks: January 1998 to June 1999.* Environmental Technical Report No. 41. Queensland Government Environmental Protection Agency, Brisbane.

Countryside Agency and Scottish Natural Heritage. 2002. Landscape Character Assessment, Guidance for England and Scotland

Covacevich, J.A. & McDonald, K.R. 1993. *Distribution & Conservation of Frogs & Reptiles of Queensland Rainforests*. Memoirs of the Queensland Museum 34(1):189-199

Crisp, M.D. 1987. A new species of Isotropis Benth. and a new record of Daviesia Smith (Fabaceae: Mirbelieae) from Queensland. Austrobaileya 2: 412-415.

CSIRO, Australian Bureau of Meteorology. 2007. Climate Change in Australia: Technical Report 2007. CSIRO

CSIRO, Maunsell Australia, and Phillips Fox. 2007. Infrastructure and Climate Change Risk Assessment for Victoria.

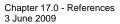
http://www.climatechange.vic.gov.au/Greenhouse/wcmn302.nsf/LinkView/5C7825D6EA8645BCCA2572E20080000D8F8E3FC6F317A487CA25702E00017C1E (Accessed 04/03/2009)

Cuthbertson R.J. and Jaume S.C. 1996. *Earthquake Hazard in Queensland*, in Queensland University Advanced Centre for Earthquake Studies (QUAKES) Report 1, pp 13-39. The University of Queensland, Brisbane.

Czechura, G. 2007. Birds. In Wildlife of Greater Brisbane. Queensland Museum.

Dear SE, Moore NG, Dobos SK, Watling KM and Ahern CR (2002). Soil Management Guidelines. In Queensland Acid Sulfate Soil Technical Manual. Department of Natural Resources and Mines, Indooroopilly, Queensland, Australia.

Dear SE, Moore NG, Watling KM, Fahl D and Dobos SK (Eds) (2004). Legislation and Policy Guide. In Queensland Acid Sulfate Soil Technical Manual. Department of Natural Resources and Mines, Indooroopilly, Queensland, Australia.



Department of Natural Resources and Mines. 2002. *Queensland Groundwater Vulnerability Mapping*, Brisbane, Queensland.

Department of Natural Resources and Water. 2006. Groundwater Resources of Queensland (Digital reproduction of 'Groundwater Resources of Queensland', Mines Department State Series, Map 4, last printed in 1987). Brisbane, Queensland.

Dixon, M. and Beumer, J. 2002. *Mitigation and Compensation for Works or Activities Causing Fish Habitat Loss*. Fish Habitat Management Operational Policy FHMOP 005. Queensland Fisheries Service, DPI.

Eby, P. 1998. An Analysis of Diet Specialization in Frugivorous Pteropus poliocephalus (Megachiroptera) in Australian Subtropical Rainforest. Australian Journal of Ecology. 23: 443–456

Ecosystem Health Monitoring Program. 2008. *Ecosystem Health Monitoring Program 2006-2007 Annual Technical Report.* South East Queensland Healthy Waterways Partnership, Brisbane.

Environmental Hydrology Associates Pty Ltd. 2006. *Groundwater Review of South East Queensland On-Shore Aquifer Systems – Draft Preliminary Scoping Report*, Rev A

Environmental Protection (Air) Policy 1997

Environmental Protection (Water) Policy 1997(Qld)

Environmental Protection Act 1994 (Qld)

Environmental Protection Agency (2008) *Biodiversity Planning Assessment mapping*. Brisbane, Queensland.

Environmental Protection Agency & Brisbane City Council. 2004. Air Emissions Inventory: South East Queensland region.

Environmental Protection Agency (2005) Queensland Water Recycling Guidelines.

http://www.nrw.qld.gov.au/compliance/wic/guidelines_recycle.html (Accessed 21/09/2007).

Environmental Protection Agency (2007) *Environmental Values and Water Quality Objectives of the Brisbane River Basin No. 143 (part) including all creeks of the Brisbane River estuary other than Oxley Creek.* Brisbane, Queensland.

Environmental Protection Agency (2008). *Regional Ecosystem Description Database (REDD). Version 5.2. Updated November 2007.* Database maintained by Queensland Herbarium. Brisbane, Queensland.

Environmental Protection Agency. 2003. *Regional Ecosystem Mapping*. Brisbane: Environmental Protection Agency.

Environmental Protection Agency. 2005. Industry Standard Construction Contaminated Sites. Melbourne, Victoria.

Environmental Protection Agency. 2008. Guidelines for Preparing a Climate Change Impact Statement.

http://www.premiers.qld.gov.au/library/scripts/objectifyMedia.asp?file=pdf/3238/58.pdf&str_title=CCIS %20Guidelines.pdf. (Accessed 02/02/2009)

Environmental Protection Agency. 2008a. Queensland Environmental Protection Agency Wildlife Online Database. http://www.epa.qld.gov.au (Accessed 27/08/2008)

Environmental Protection Agency. 2008b. Queensland Environmental Protection Agency Essential Habitat Mapping tool. http://www.epa.qld.gov.au. (Accessed 23/07/2008)

Environmental Protection Agency. 2008c. Koala Habitat Maps by Lot and Plan or Street. http://www.epa.qld.gov.au. (Accessed 29/08/2008)

Environmental Protection Agency. Water Quality guidelines Policy 2.4.1 Water Quality and 2.44 Stormwater management implementation guidelines for planning schemes and development assistance. Brisbane, Queensland.

Franklin D.C., Menkhorst P.W., and Robinson J.L. 1989. *Ecology of the Regent Honeyeater Xanthomyza phrygia* .Emu 89: 140-154


Garnaut, R. 2008. The Garnaut Climate Change Review.

http://www.garnautreview.org.au/CA25734E0016A131/pages/draft-report. (Accessed 03/02/2009)

Garnett, S.T, and Crowley, G. M. 2000. *The Action Plan for Australian Birds 2000*. Environment Australia. http://www.environment.gov.au. (Accessed 29/08/2008)

Gaull, B.A et al. 1990. *Probablistic earthquake risk maps of Australia*. Australian Journal of Earth Sciences, 37:169-187.

GHD. 2007. *Kenmore Bypass Preliminary Feasibility Study.* Prepared by GHD for the Department of Main Roads, Brisbane.





Hall, L. 2007. Bats. In "Wildlife of Greater Brisbane". Queensland Museum

Holmes Air Sciences. 2004. *Air Quality Impact Assessment: Brisbane North-South Bypass Tunnel. P*repared by Holmes Air Sciences for Sinclair Knight Merz / Connell Wagner Joint Venture on behalf of Brisbane City Council, December 2004.

Hurley, P. 2005a. *The Air Pollution Model (TAPM) Version 3, Part 1: Technical Description.* CSIRO Atmospheric Research Technical Paper No. 71, CSIRO Division of Atmospheric Research, Melbourne.

Hurley, P. 2005b. *The Air Pollution Model (TAPM) Version 3: User Manual.* CSIRO Atmospheric Research Technical Paper No. 31, CSIRO Division of Atmospheric Research, Melbourne.

Hurley, P., Physick, W., Luhar, A. and Edwards, M. 2005. *The Air Pollution Model (TAPM) Version 3, Part 2: Summary of Some Verification Studies*. CSIRO Atmospheric Research Technical Paper No. 72, CSIRO Division of Atmospheric Research, Melbourne.

Intergovernmental Panel on Climate Change. 2007. IPCC Fourth Assessment Report. http://www.ipcc.ch/ipccreports/ar4-wg1.htm (Accessed 24/01/2009)

Isaac B., Cooke R., Simmons D., and Hogan F. 2008. *Predictive mapping of powerful owl (Ninox strenua) breeding sites using Geographical Information Systems (GIS) in urban Melbourne, Australia.* Landscape and Urban Planning. 84(3-4): 212-218

Jessup, L.W. and Guymer G.P. 1985. *A revision of Fontainea Heckel (Euphorbiaceae-Cluytieae)*. Austrobaileya 2 (2): 112-125.

Katestone Environmental, report to Brisbane City Council, 2004, Trend analysis of Brisbane Air Quality 1978-2003

Kern, U., Wüst, W., Daub, J., Striebel, T., Herrmann, R. 1992. *Abspülverhalten von Schwermetallen und organischen Mikroschadstoffen im Straßenabfluß*. gwf 133 (11), 567–574 (München).

Kumar, An., Woods, M., El-Merhibi, A., Bellifemine, D., Hobbs, D. and Doan, H. 2002. The Toxicity of Arterial Road Runoff in Metropolitan Adelaide – Stage 2. Prepared by the School of Pharmaceutical, Molecular and Biomedical Sciences, University of South Australia for Transport SA, June 2002.

Landscape Institute with Institute of Environmental Management & Assessment. 2002. *Guidelines for Landscape and Visual Impact Assessment*. Second Edition. London / New York Spon Press

Maunsell. 2009. Kenmore Bypass Geotechnical Assessment.

Maunsell. 2009. Kenmore Bypass Hydraulic Impact Assessment Report.

Maunsell. 2009. Kenmore Bypass Options Analysis, Part One: Option Development Report.

McKilligan, N. 2005. *Herons, Egrets and Bitterns: Their Biology and Conservation in Australia*. CSIRO Publishing, Collingwood, Victoria, Australia

Melbourne Water. 2008. *Threatened, Migratory and Marine Terrestrial Fauna Species Descriptions*. Available at: http://www.melbournewater.com.au

Menkhorst P.W., Weavers B.W. and Alexander J.S.A. 1988. *Distribution, Habitat and Conservation Status of the Squirrel Glider Petaurus australis (Petauridae: Marsupialia) in Victoria*. Australian Wildlife Research 15: 59-71

Moggill Creek Catchment Group. 2003. *Moggill Creek Catchment Group Strategic Plan, September 2003.* Available at: www.moggillcreek.org.au (Accessed 29/08/2008).

Munro U. and McFadden M. 2005. Food consumption, body mass and fat deposition in captive regent honeyeaters, Xanthomyza phrygia (Meliphagidae), during the non-breeding season. Journal of Ornithology. 146(1): NCCMA (North Central Catchment Management Authority). http://www.vic.waterwatch.org.au

Murray Darling Basin Initiative. n.d. Australian Smelt. http://kids.mdbc.gov.au

National Environmental Protection Council. 1998. *National Environmental Protection Measure*, National Environmental Protection Council. 2004. *National Environmental Protection (Air Toxics)*

Measure

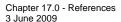
Nattrass, Ric. 2008. Kenmore By-Pass, Koala Habitat Study; Past, Present and Future. Brisbane.

Nature Conservation (Koala) Conservation Plan 2006 (Qld), s 15

Nature Conservation (Koala) Conservation Plan 2006 (Qld), s 16

Nature Conservation Act 1992 (Qld), s 73

Neale D and Wainwright D. 2001. Roadside Air Quality in South-East Queensland. Queensland EPA Environmental Technical Report Number 38





New South Wales. Department of Environment and Climate Change. 2002. *Approved NSW Recovery Plan for the Red Goshawk (Erythrotriorchis radiatus)*. http://www.environment.nsw.gov.au. (Accessed 29/08/2008)

New South Wales. Department of Environment and Climate Change. 2008. *Threatened Species Profiles*. http://threatenedspecies.environment.nsw.gov.au (Accessed 21/08/2008)

New South Wales. Department of Primary Industries. 2006. *Proposed Determination-Purple-Spotted-Gudgeon*. Fisheries Scientific Committee. http://www.dpi.nsw.gov.au

New South Wales. Department of Primary Industries. u.n. What Fish Is This? A Guide to Freshwater Fish in NSW. http://www.dpi.nsw.gov.au

New South Wales. Road and Traffic Authority. 2005. Shotcrete Design Guidelines - Design guidelines to avoid, minimise and improve the appearance of shotcrete. RTA. June 2005.

http://www.rta.nsw.gov.au/constructionmaintenance/downloads/urbandesign/shotcrete_design_guidelines_dl1.html

Pavey, C.R., Smith, A.K., and Mathieson, M.T. 1994. The Breeding Season Diet of the Powerful Owl Ninox strenua at Brisbane, Queensland. Emu. 94(4): 278 – 284

PIARC. 2004. Road Tunnels: Vehicle Emissions and Air Demand for Ventilation, PIARC Technical Committee on Road Tunnels, ISBN 2-84060-177-X, November 2004.

Property Data Solutions, 2008, www.pdslive.com.au

Queensland Herbarium. 2006. HERBRECS. Brisbane: Environmental Protection Agency.

Queensland Museum. 2007. Wildlife of Greater Brisbane (ed 1995). Queensland Museum

Queensland Water Commission. 2007. A Framework for a South East Queensland Regional Demand Management Program 2007-2009 (draft for consultation). Queensland Water Commission, March 2007

Queensland Water Commission. 2008. *High Level Water Restriction Residential and Non-residential*. Queensland Water Commission, July 2008.

www.qwc.qld.gov.au/myfiles/uploads/high%20level%20restrictions/high%20level%20restrictions.pdf (accessed 10/9/08).

Queensland. Queensland Parks and Wildlife Service. 2001. *Recovery Plan for the Angle-stemmed Myrtle Austromyrtus gonoclada 2001-209*; *2005*. Report to Environment Australia, Canberra. Queensland Parks and Wildlife Service, Brisbane.

Queensland. Department of Environment (1998) Draft Guidelines for the Assessment and Management of Contaminated Land in Queensland.

Queensland. Department of Infrastructure and Planning. 2008. *South East Queensland Infrastructure Plan and Program*. Department of Infrastructure and Planning, Brisbane.

Queensland. Department of Local Government, Planning, Sport and Recreation. 2005. South East Queensland Regional Plan, 2005 - 2026. Office of Urban Management, Brisbane.

Queensland. Department of Local Government, Planning, Sport and Recreation. 2007. South East Queensland Regional Plan 2005-2026 Implementation Guideline No 8—Identifying and protecting scenic amenity values. Office of Urban Management. Department of Infrastructure. September 2007. Brisbane.

Queensland. Department of Main Roads. 2002. Road Drainage Design Manual. Brisbane.

Queensland. Department of Main Roads. 2004. *Road Landscape Manual . Amendment No. 1. October 2004.* Brisbane.

Queensland. Department of Main Roads. 2004. Road Project Environmental Processes Manual. Brisbane.

Queensland. Department of Main Roads. 2007. *Kenmore Bypass Traffic Need/Benefit Assessment, Stage 1a: Kenmore Bypass Planning Study*. Brisbane.

Queensland. Department of Main Roads. 2008a. *Historical Cultural Heritage Desktop Study*. Brisbane. Queensland. Department of Main Roads. 2008b. *Road Traffic Noise Management: Code of Practice*. Brisbane.

Queensland. Department of Natural Resources and Water. 2002. South East Queensland Region Geoscience data set, SEQ GIS Version 2, November 2002.

Queensland. Department of Natural Resources and Water. 2007. *Queensland Urban Drainage Manual, Volume 1*. Brisbane

Queensland. Department of Natural Resources and Water. 2008. www.nrw.qld.gov.au





Queensland. Department of Natural Resources and Water. n.d. *Guideline – Activities in a watercourse, lake or spring carried out by an entity.* Brisbane.

Queensland. Department of Primary Industries and Fisheries. 2008. Declared Pests.

http://www.dpi.qld.gov.au. (Accessed 29/08/2008)

Queensland. Department of Primary Industries and Fisheries. 2008. Fire Ants.

http://www.dpi.gld.gov.au. (Accessed 29/08/2008)

Queensland. Department of Primary Industries and Fisheries. 2008. Restricted Area Search Engine (for Red Imported Fire Ants). http://www2.dpi.qld.gov.au (Accessed 23/07/2008)

Queensland. Office of Climate Change. 2008. Climate Change in Queensland – What the Science is Telling Us. Queensland Government.

http://www.climatechange.qld.gov.au/downloads/downloads/ClimateScienceReport_WEB.pdf (Accessed 08/01/09)

Queensland. Office of Climate Change. 2008. Climate Smart 2050.

http://www.climatechange.qld.gov.au/downloads/downloads/ClimateSmart_2050.pdf (Accessed 09/01/2009)

Quin D.G. 1995. Population Ecology of the Squirrel Glider (Petaurus norfolcensis) and the Sugar Glider (P. breviceps) (Marsupialia:Petauridae) at Limeburners Creek, on the Central North Coast of New South Wales. Wildlife Research 22: 471-505

Robinson, M. 1998. A Field Guide to Frogs of Australia. Australian Museum/Reed Books, Sydney

Royal Botanic Gardens Sydney. 2002. The Cycads Pages. http://plantnet.rbgsyd.nsw.gov.au/ (Accessed 3/07/2008)

Ryan, S. 2006. *Red Goshawk Erythrotriorchis radiatus. Conservation Management Profile.* Queensland Government Environmental Protection Agency, Queensland Parks and Wildlife Service. http://www.epa.qld.gov.au. (Accessed 28/08/2008)

SAI Global, 1994. AS3780: The Storage and Handling of Corrosive Substances. Available online AS3780: http://www.saiglobal.com/

SAI Global, 2004. AS1940: Storage and Handling of Flammable and Combustible Liquids. Available online http://www.saiglobal.com/

SAI Global, 2007. AS1170.4-1993 and AS 1170.4-2007: Structural design actions - Earthquake actions in Australia. Available online http://www.saiglobal.com/

Saunders, D.,L. and Heinsohn, R. 2008. Winter Habitat Use by the Endangered, Migratory Swift Parrot (Lathamus discolor) in New South Wales. Emu. 108: 81–89

Scire, J.S., D.G. Strimaitis and R.J. Yamartino. 2000a. A User's Guide for the CALPUFF Dispersion Model. Version 5. Earth Tech, Inc., Concord, MA.

Scire, J.S., Robe, F.R, Fernau, M.E. and Yamartino, R.J. 2000b. *A User's Guide for the CALMET Meteorological Model.* Earth Tech Inc.

Simpson, K. and Day, N. 2004. *Field Guide to the Birds of Australia*. Penguin Books Ltd, Camberwell, Victoria

Sinclair Knight Merz. 1994. *Moggill Creek Flood Study – Final Report*. Prepared by SKM for Brisbane City Council, Brisbane.

Sinclair Knight Merz. 1996. *Cubberla Creek Flood Study – Final Report.* Prepared by SKM for Brisbane City Council, Brisbane.

Sinclair Knight Merz-Connell Wagner Joint Venture. 2007. Northern Busway Concept Design and Impact Management Plan: Royal Children's Hospital to Kedron. Produced for TRANSLink.

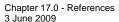
Slater, P., Slater, P. and Slater, R. 2006. *The Slater Field Guide to Australian Birds*. Weldon Publishing, Smithfield, NSW

Stanley, T.D. and Ross, E.M. 1983. *Flora of South-eastern Queensland*. Volume 1. Queensland Herbarium, Queensland Department of Primary Industries.

Stanley, T.D. and Ross, E.M. 1986. *Flora of South-eastern Queensland*. Volume 2. Queensland Herbarium, Queensland Department of Primary Industries.

Stanley, T.D. and Ross, E.M. 1989. *Flora of South-eastern Queensland.* Volume 3. Queensland Herbarium, Queensland Department of Primary Industries.

Stanley, T.D. and Ross, E.M. 1995. *Flora of South-eastern Queensland.* Volume 1. Queensland Herbarium, Queensland Department of Primary Industries.





Stanley, T.D. and Ross, E.M. 2002. *Flora of South-eastern Queensland*. Volume 2. Queensland Herbarium, Queensland Department of Primary Industries.

Strahan, R. (ed). 1995. The Mammals of Australia. Reed New Holland Sydney

The Institute of Engineers Australia. 1996. *Soil Erosion and Sediment Guidelines for Queensland Construction Sites*, IEAust: Brisbane

The Institute of Engineers Australia. 1997. *Australian Rainfall and Runoff, Volume 2*. Barton, ACT. The Institution of Lighting Engineers. 2005. *Guidance Notes for Reduction of Obtrusive Lighting*. UK The University of Queenland Archaeological Services Unit. 2008. *An Archaeological Survey for the Proposed Kenmore Bypass, Southeast Queensland*. Unpublished report to the Department of Main Roads, School of Social Science, The University of Queensland.

Tidemann, C. R. 1999. The Biology and Management of the Greyheaded Flying Fox, Pteropus poliocephalus. Acta Chiropter. 1:151–164

Tidemann, C.R. and Nelson, J.E. 2004. *Long-Distance Movements of the Grey-Headed Flying Fox (Pteropus poliocephalus)*. Journal of Zoology. 263: 141–146

Titely Electronics. 2008. AnaBat Detector Technology. http://www.titley.com.au. (Accessed 29/08/2008)

Turrbal Association Inc. 2008. *Cultural Heritage Report (Indigenous Historical and Cultural heritage Analysis) for the Proposed Kenmore Bypass Project.* Brisbane.

United States Department of Agriculture, Forest Service. 1996. *Landscape Aesthetics, A Handbook for Scenery Management*. (Agricultural Handbook Number 701): United States Department of Agriculture, Forest Service

United States Environmental Protection Agency. 2009. Potential for Reducing Greenhouse Gas Emissions in the Construction Sector. http://www.epa.gov/ispd/pdf/construction-sector-report.pdf (Accessed 10/01/09)

Van Dyck, S. and Janetzki, H. 2007. *Mammals in Wildlife of Greater Brisbane*. Queensland Museum VicRoads. 2009. Framework to Calculate Greenhouse Gas Emissions from Road Construction. http://www.vicroads.vic.gov.au/Home/PublicTransportAndEnvironment/Environment/EnvironmentalProtection/Greenhouse.htm (Accessed 04/02/2009)

Water Act 2000 (Qld)

Water Resource (Moreton) Plan 2007 (Qld)

Webb, G. 2001. A City-wide Assessment of Water Quality in Brisbane's Creeks October 1999 - April 2000. Environment Technical Report No. 39. Queensland Government Environmental Protection Agency, Brisbane.

Willmott, W & Stevens, N. 1992. Rocks and Landscapes of Brisbane and Ipswich. Brisbane, Queensland.

